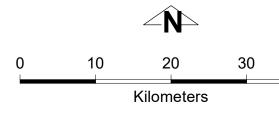


omissions or errors in this electronic planning map, please advise the Department of Planning, Lands and Heritage at spatialdata@dplh.wa.gov.au

SPRINGVALE-LANSDOV

## Shire of Derby/West Kimberley

Local Planning Scheme No. 9 (District Scheme)




# LEGEND LOCAL SCHEME RESERVES Civic and Community



**CE** Cemetery Education ES/ //GS// Heritage  $\mathbb{R}$ 

# LOCAL SCHEME ZONES





### OTHER CATEGORIES (see scheme text for additional information)

(see scheme text for additional information)		
<u>[]]</u>	Scheme Area Boundary	
	Local	Government Boundary
	R20	R Codes
	A1	Additional Uses
	R1	Restricted Uses
	SU1	Special Use Area
	SCA1	Special Control Area - Public Drinking Water
	SCA2	2 Special Control Area - Wastewater Treatmen
	SCA3	Special Control Area - Environment (Coastal
	SCA4	Special Control Area - Groundwater Protection

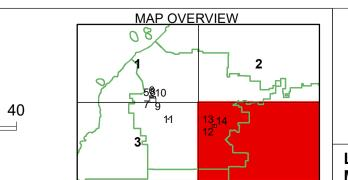


Waterbodies

VERSION No 1

### Shire of Derby/West Kimberley

Local Planning Scheme No. 9 (District Scheme)



Authorised: T.Servaas

Plot Date: €JÁÖ^&^{ à^r 2024

G.Gazette: Thursday, 5th December 2024

Local Planning Scheme Map No. 4 of 14 MAP: Derby West Kimberley South East

Emergency Services Government Services Infrastructure Services M Medical Services Recreational Special Purpose Reserve Strategic Infrastructure

Rural Smallholdings

er Source Area ent Plant Odour Buffer al Hazard Risk Area) tion Area

Produced by Data Analytics, Department of Planning, Lands and Heritage.