© 2024 Western Australian Land Information Authority Location information data licensed from Western Australian Land Information Authority (WALIA) trading as Landgate. Copyright in the location information data remains with WALIA. WALIA does not warrant the accuracy or completeness of the location information data or its suitability for any particular purpose.

Produced by Data Analytics, Department of Planning, Lands and Heritage.

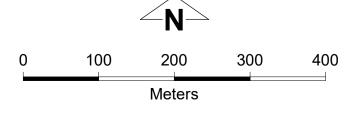


Department of **Planning**, Lands and Heritage

This electronic planning map has been prepared and made available for public inspection by the Western Australian Planning Commission pursuant to section 267B of the *Planning and Development Act 2005.* Whilst all care has been taken to accurately portray the original map, spatial data can be subject to modification over time. If you wish to use a copy of this map in any proceedings, a copy certified by the Commission (or its delegates) under section 267C is evidence of the contents of the electronic map or a part of the map. If you have questions about the publication or certification of a map, or suspect any omissions or errors in this electronic planning map, please advise the Department of Planning, Lands and Heritage at spatialdata@dplh.wa.gov.au

# Shire of Carnarvon

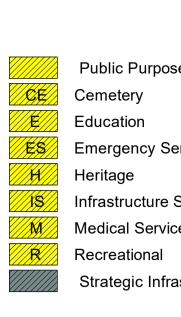
Local Planning Scheme No. 13 (District Scheme)



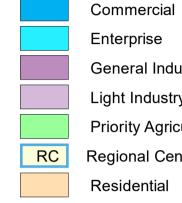
# LEGEND

### LOCAL SCHEME RESERVES





### LOCAL SCHEME ZONES



Enterprise General Industry Light Industry Priority Agriculture Regional Centre



Rural **Rural Residential** Service Commercial Special Use Tourism Urban Development

## OTHER CATEGORIES

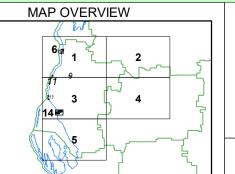
(see scheme text for additional information)	
[]	Scheme Area Boundary
	Local Government Boundary
	R20 R Codes
	A1/AR1 Additional Uses/Additional Uses Reserves
	R1 Restricted uses
	SU1 Special Use Area
	SCA1 Special Control Area - Infrastructure
	SCA2 Special Control Area - Public Drinking Water S
	SCA3 Special Control Area - Flood Prone Area
	SCA4 Special Control Area - Infrastructure
	SCA5 Special Control Area - General
	SCA6 Special Control Area - Infrastructure
	SCA7 Special Control Area - Infrastructure
	SCA8 Special Control Area - Environment
	SCA9 Special Control Area - General
	SCA10 Special Control Area - General
	SCA11 Special Control Area - General
	No Zono

No Zone

VERSION No 1

## Shire of Carnarvon

Local Planning Scheme No. 13 (District Scheme)



Authorised: T.Servaas

Plot Date: 17 February 2023

G.Gazette: Tuesday, 3 November 2020

Local Planning Scheme Map No. 12 of 28 MAP: Quobba Homestead

Public Purposes CE Cemetery Education Emergency Services Heritage Infrastructure Services Medical Services

Strategic Infrastructure

Source Area