

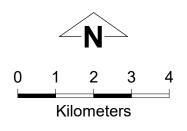
Lands and Heritage

This electronic planning map has been prepared and made available for public inspection by the Western Australian Planning Commission pursuant to section 267B of the *Planning and Development Act 2005.* Whilst all care has been taken to accurately portray the original map, spatial data can be subject to modification over time. If you wish to use a copy of this map in any proceedings, a copy certified by the Commission (or its delegates) under section 267C is evidence of the contents of the electronic map or a part of the map. If you have questions about the publication or certification of a map, or suspect any omissions or errors in this electronic planning map, please advise the Department of Planning, Lands and Heritage at spatialdata@dplh.wa.gov.au

© 2024 Western Australian Land Information Authority Location information data licensed from Western Australian Land Information Authority (WALIA) trading as Landgate. Copyright in the location information data remains with WALIA. WALIA does not warrant the accuracy or completeness of the location information data or its suitability for any particular purpose.

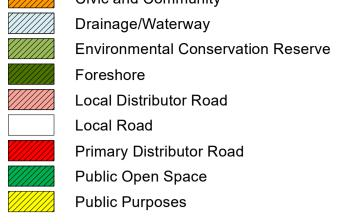
Produced by Data Analytics, Department of Planning, Lands and Heritage. Shire of Exmouth

Local Planning Scheme No. 4 (District Scheme)




LEGEND







LOCAL SCHEME ZONES



General Industry Industrial Development Light Industry Residential



OTHER CATEGORIES

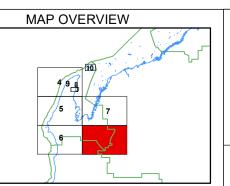
(see scheme text for additional information)			
===	Scheme Area Boundary		
	Local Government Boundary		
 	R20 R Codes		
1111	A1 Additional Uses		
1111	R1 Restricted uses		
	RR1 Rural Residential Area		
	SU1 Special Use Area		
E.M.	SCA1 Exmouth Water Reserve Special Control Area 1		

	SCA2	Exr
kiiii	SCA3	Exr
EXIS	SCA4	Exr
	SCA5	Flo
	SCA6	Min
	No Zor	ne

VERSION No 1

Shire of Exmouth

Local Planning Scheme No. 4 (District Scheme)



Authorised: T.Servaas

Plot Date: 21 October 2024

G.Gazette: Tuesday, 12 March 2019

Local Planning Scheme Map No. 8 of 10 MAP: Exmouth Locality South East

CP Public Purposes : Car Park Public Purposes : Cemetery **E** Public Purposes : Education **GS** Public Purposes : Government Services Public purposes : Heritage Public Purposes : Infrastructure Services Public Purposes : Medical Services B Public Purposes : Recreational Strategic Infrastructure

xmouth Waste Water Treatment Plant Special Control Area 2 xmouth Power Station Special Control Area 3 xmouth Aerodrome Special Control Area 4 oodplain Special Control Area 5 inilya-Exmouth Road Special Control Area 6

Waterbodies