

Department of **Planning**, Lands and Heritage

This electronic planning map has been prepared and made available for public inspection by the Western Australian Planning Commission pursuant to section 267B of the *Planning and Development Act 2005.* Whilst all care has been taken to accurately portray the original map, spatial data can be subject to modification over time. If you wish to use a copy of this map in any proceedings, a copy certified by the Commission (or its delegates) under section 267C is evidence of the contents of the electronic map or a part of the map. If you have questions about the publication or certification of a map, or suspect any omissions or errors in this electronic planning map, please advise the Department of Planning, Lands and Heritage at spatialdata@dplh.wa.gov.au

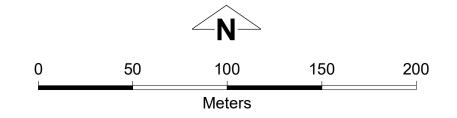
© 2024 Western Australian Land Information Authority Location information data licensed from Western Australian Land Information Authority (WALIA) trading as Landgate. Copyright in the location information data remains with WALIA. WALIA does not warrant the accuracy or completeness of the location information data or its suitability for any particular purpose.

STOCK ROUTE ROAD

Produced by Data Analytics, Department of Planning, Lands and Heritage.

Shire of Wickepin Local Planning Scheme No. 4


(District Scheme)





LEGEND

LOCAL SCHEME RESERVES				
	Conservation			
	NR	Conservation : Nature reserve		
	Local road			
	Major re	gional road		
	Public purposes			
	А	Public purposes : Airport		
	AMB	Public purposes : Ambulance depot		
	CEM	Public purposes : Cemetery		
	СН	Public purposes : Church		
	GR	Public purposes : Government requirements		
	G	Public purposes : Gravel		




LOCAL SCHEME ZONES

Development		
RES Development : Residential		
General agriculture		
Industry		

Res
Rura
Rura
Tow

OTHER CATEGORIES

(see scheme text for additional information)

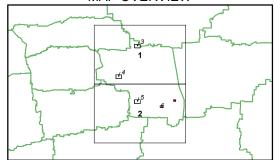


Local Government boundary R20 R Codes SCA1 Special control areas Heritage listed site

VERSION No 1

Shire of Wickepin

Local Planning Scheme No. 4 (District Scheme)



Plot Date: 23 October 2024

G.Gazette: Wednesday, 12 December 2007

Local Planning Scheme Map No. 7 of 7 MAP: Harrismith Townsite

HIS	Public purposes : Historic site
PS	Public purposes : Primary school
PS/HS	Public purposes : Primary school/high school
Q	Public purposes : Quarry
TS	Public purposes : Trig station
WD	Public purposes : Waste disposal
WWTP	Public purposes : Wastewater treatment plant
WS	Public purposes : Water supply
W	Public purposes : Waterway
Railway	

sidential

- ral residential
- ral townsite
- vn centre