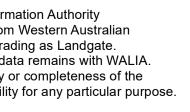


Department of **Planning,** Lands and Heritage

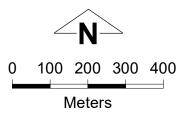
This electronic planning map has been prepared and made available for public inspection by the Western Australian Planning Commission pursuant to section 267B of the *Planning and Development Act 2005.* Whilst all care has been taken to accurately portray the original map, spatial data can be subject to modification over time. If you wish to use a copy of this map in any proceedings, a copy certified by the Commission (or its delegates) under section 267C is evidence of the contents of the electronic map or a part of the map. If you have questions about the publication or certification of a map, or suspect any omissions or errors in this electronic planning map, please advise the Department of Planning, Lands and Heritage at spatialdata@dplh.wa.gov.au

© 2024 Western Australian Land Information Authority Location information data licensed from Western Australian Land Information Authority (WALIA) trading as Landgate. Copyright in the location information data remains with WALIA. WALIA does not warrant the accuracy or completeness of the location information data or its suitability for any particular purpose.

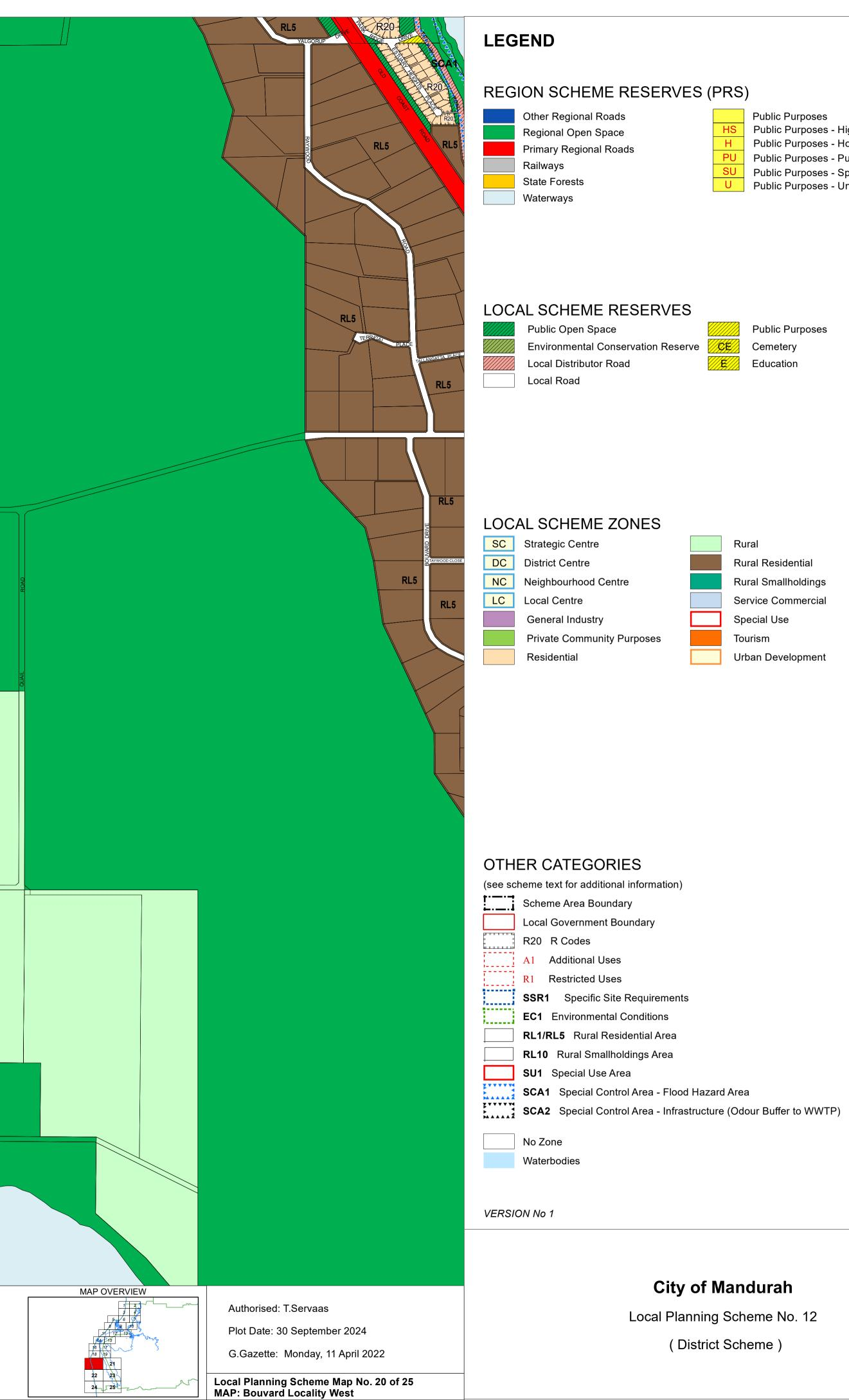
Produced by Data Analytics, Department of Planning, Lands and Heritage.



City of Mandurah Local Planning Scheme No. 12 (District Scheme)



WHITE HILL ROAD



Public Purposes Public Purposes - High School Public Purposes - Hospital Public Purposes - Public Utilities Public Purposes - Special Uses U Public Purposes - University

Public Purposes

Service Commercial