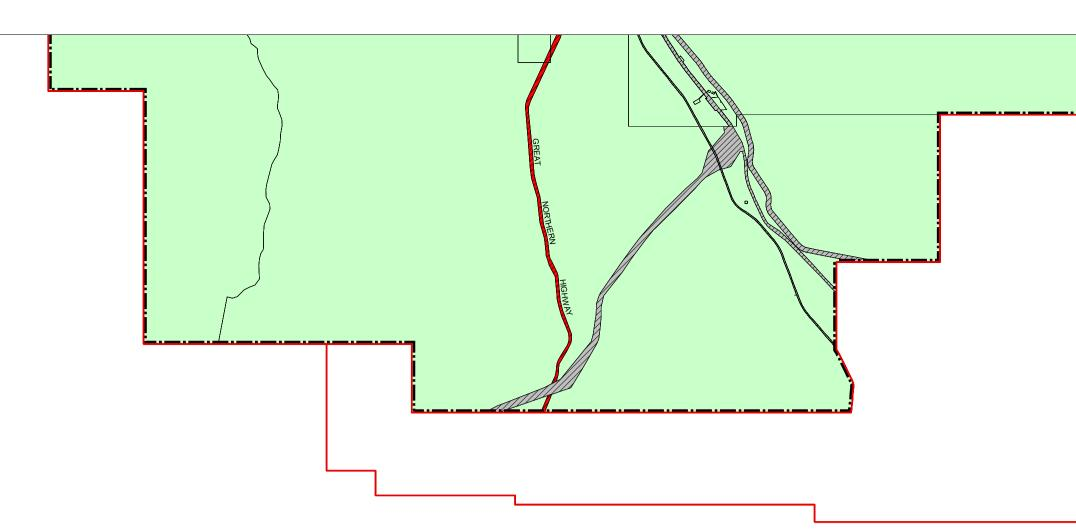


Lands and Heritage

This electronic planning map has been prepared and made available for public inspection by the Western Australian Planning Commission pursuant to section 267B of the Planning and Development Act 2005. Whilst all care has been taken to accurately portray the original map, spatial data can be subject to modification over time. If you wish to use a copy of this map in any proceedings, a copy certified by the Commission (or its delegates) under section 267C is evidence of the contents of the electronic map or a part of the map. If you have questions about the publication or certification of a map, or suspect any omissions or errors in this electronic planning map, please advise the Department of Planning, Lands and Heritage at spatialdata@dplh.wa.gov.au

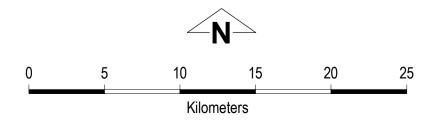
© 2024 Western Australian Land Information Authority Location information data licensed from Western Australian Land Information Authority (WALIA) trading as Landgate. Copyright in the location information data remains with WALIA. WALIA does not warrant the accuracy or completeness of the location information data or its suitability for any particular purpose.

Produced by Data Analytics, Department of Planning, Lands and Heritage.



Town of Port Hedland

Local Planning Scheme No. 7 (District Scheme)

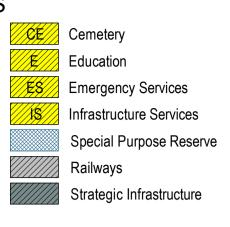


LEGEND

LOCAL SCHEME RESERVES



Environmental Conservation Reserve District Distributor Road Primary Distributor Road



LOCAL SCHEME ZONES



Commercial General Industry Industrial Development Light Industry

Private Clubs, Institutions and Place of Worship

Residential

OTHER CATEGORIES

(see sche	me text for additional information)
<u> </u>	Scheme Area Boundary
	Local Government Boundary
	R20 R Codes
	A1 Additional Uses
	SU1 Special Use Area
	SCA1 Boodarie Industrial Buffer
	SCA2 Gas Power Station
	SCA3 Waste Water Treatment Plant Odour Buffer
	SCA4 South Hedland Landfill Odour Buffer
	SCA5 Mining Dust Buffer Special Control Area
	SCA6 Public Drinking Water Source Area
	SCA7 Coastal Hazard and Risk Management Adaptation Area
	No Zone
	Ocean
	No Zone Ocean

VERSION No 1

Town of Port Hedland

Local Planning Scheme No. 7 (District Scheme)

MAP OVERVIEW

Authorised: T.Servaas

Plot Date: 24 July 2024

G.Gazette: Wednesday, 20 January 2021

Local Planning Scheme Map No. 3 of 12 MAP: Port Hedland South



Rural Rural Residential Settlement Special Use Strategic Industry Tourism Urban Development