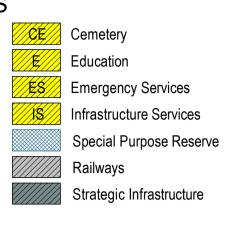


LEGEND


LOCAL SCHEME RESERVES



Environmental Conservation Reserve District Distributor Road Primary Distributor Road



LOCAL SCHEME ZONES



Commercial General Industry Industrial Development Light Industry

Private Clubs, Institutions and Place of Worship

Residential

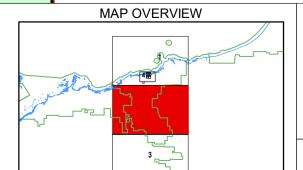
OTHER CATEGORIES

(see sche	eme text for additional information)
<u> </u>	Scheme Area Boundary
	Local Government Boundary
	R20 R Codes
	A1 Additional Uses
	SU1 Special Use Area
	SCA1 Boodarie Industrial Buffer
	SCA2 Gas Power Station
	SCA3 Waste Water Treatment Plant Odour Buffer
	SCA4 South Hedland Landfill Odour Buffer
	SCA5 Mining Dust Buffer Special Control Area
	SCA6 Public Drinking Water Source Area
	SCA7 Coastal Hazard and Risk Management Adaptation Area
	No Zone
	Ocean

VERSION No 1

Town of Port Hedland

Local Planning Scheme No. 7 (District Scheme)



Authorised: T.Servaas

Plot Date: 24 July 2024

G.Gazette: Wednesday, 20 January 2021

Local Planning Scheme Map No. 2 of 12 MAP: Port Hedland Central



Rural Rural Residential Settlement Special Use Strategic Industry Tourism Urban Development