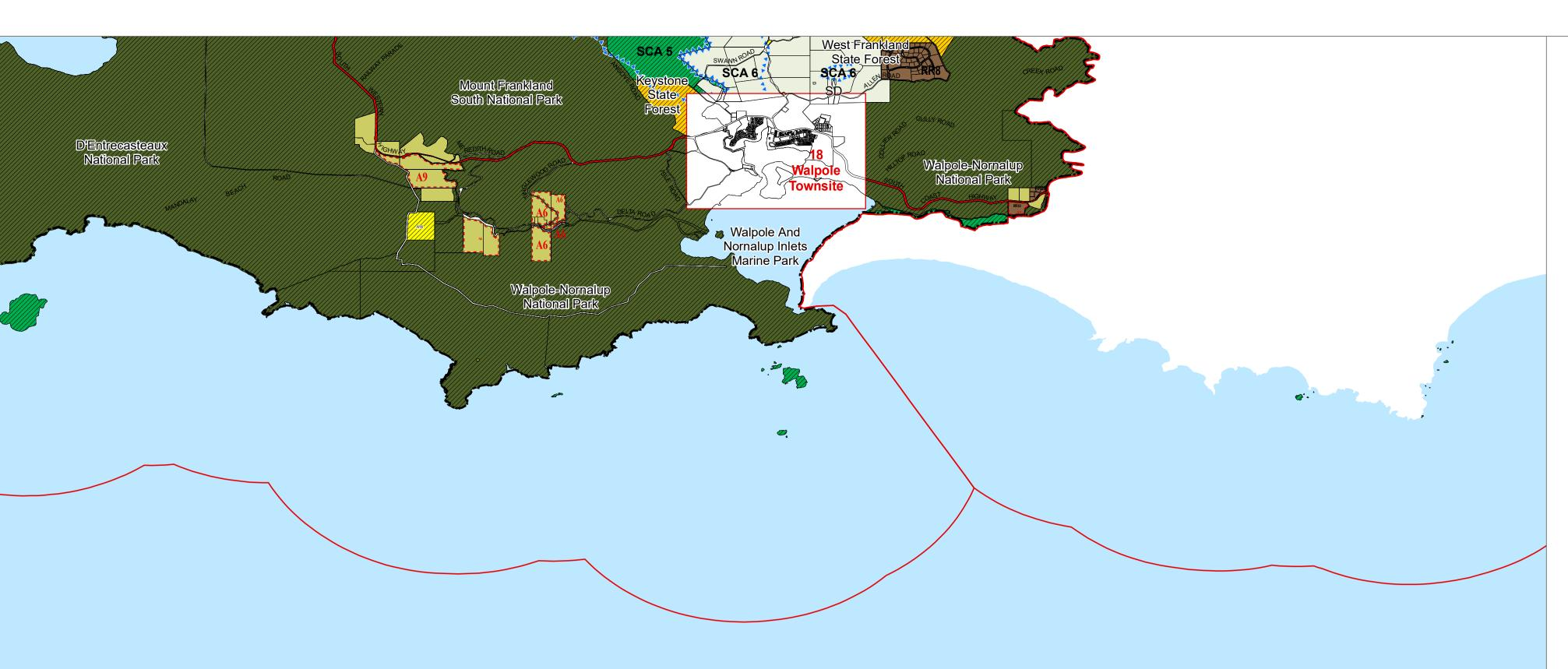


Department of Planning, Lands and Heritage

This electronic planning map has been prepared and made available for public inspection by the Western Australian Planning Commission pursuant to section 267B of the Planning and Development Act 2005. Whilst all care has been taken to accurately portray the original map, spatial data can be subject to modification over time. If you wish to use a copy of this map in any proceedings, a copy certified by the Commission (or its delegates) under section 267C is evidence of the contents of the electronic map or a part of the map. If you have questions about the publication or certification of a map, or suspect any omissions or errors in this electronic planning map, please advise the Department of Planning, Lands and Heritage at spatialdata@dplh.wa.gov.au

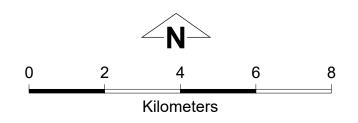
© 2024 Western Australian Land Information Authority Location information data licensed from Western Australian Land Information Authority (WALIA) trading as Landgate. Copyright in the location information data remains with WALIA. WALIA does not warrant the accuracy or completeness of the location information data or its suitability for any particular purpose.

Produced by Data Analytics, Department of Planning, Lands and Heritage.



Shire of Manjimup

Local Planning Scheme No. 4 (District Scheme)

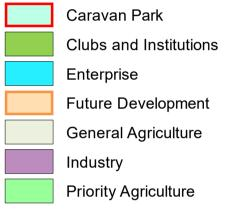



LEGEND

LOCAL SCHEME RESERVES			
	Highway/Main Road		
	Local Roads		
	National Park and Other Conservation Reserves		
	Parks and Recreation		
	Public Purposes		
AC	Public Purposes : Access		
APH	Public Purposes : Aged Persons Housing		
	Public Purposes : Airfield		
<u>//¢//</u>	Public Purposes : Cemetery		
	Public Purposes : Civic		
<u> </u>	Public Purposes : Crown Lease		
DGE	Public Purposes : Drainage		
EMG	Public Purposes : Emergency Services		
FESA	Public Purposes : Fire and Emergency Services		
// \	Public Purposes : Fire Station		
GOV	Public Purposes : Government Requirements		
<u>S</u>	Public Purposes : Government Timber		
GR	Public Purposes : Gravel		
HALL	Public Purposes : Hall		
145	Public Purposes : High School		
HUST	Public Purposes : Historical Site		
	Public Purposes : Hospital		



LOCAL SCHEME ZONES





OTHER CATEGORIES

(see scheme text for additional information)					
[]]]	Scheme Area Boundary				
	Local Government Boundary				
	R20	R Codes			
	A1	Additional Uses			
	R1	Restricted Uses			
[]]]	ASR1	Additional Site Requirements			
	RR1	Rural Residential Area			
	SU1	Special Use Area			
	DIA1	Development Investigation Area			
	PP1	Planning Precincts			

	SCA1
EIIA	SCA2
EIIA	SCA3
	SCA4
E	SCA5
E	SCA6
ELLA	SCA7
ELLA	SCA8
E	SCA9
E	SCA10
1	TE1
	No Zon

VERSION No 1

Shire of Manjimup

Local Planning Scheme No. 4 (District Scheme)

MAP OVERVIEW **12**₁₃ 14 16_{,15}

Authorised: T.Servaas

Plot Date: 17 June 2024

G.Gazette: Wednesday, 8 December 2010

Local Planning Scheme Map No. 5 of 18 MAP: Manjimup Locality South

MAX Public Purposes : Navigational Aid Public Purposes : Place of Worship Public Purposes : Police Public Purposes : Primary School Public Purposes : Private School Public Purposes : Quarry Public Purposes : Religious Institution Public Purposes : Rifle Range Public Purposes : Sanitary and Rubbish Disposal Site Public Purposes : Sewage Disposal Public Purposes : Shire Depot Public Purposes : St. John's Ambulance Public Purposes : Stock Holding Yards Public Purposes : Swimming Pool Public Purposes : Unallocated Crown Land Public Purposes : Waste Transfer Station Public Purposes : Water Service Public Purposes : Waterway Railways State Forest and Other Forest Reserves

Waterways

SCA - Lefroy Brook Catchment Area

SCA - Manjimup Dam Catchment Area

SCA - Manjimup Phillips Creek Catchment Area

SCA - Quinninup/Karri Lake Catchment area

SCA - Walpole Weir Catchment Area

SCA - Butlers Creek Dam Catchment Area

SCA - Northcliffe Catchment Area

SCA - Airstrip Obstacle Limitation

SCA - Structure Plan Area

SCA - Lake Muir Consultation Area

Tourist Enterprise Area

Waterbodies