

LEGEND

REGION SCHEME RESERVES (MRS)

Civic and Cultural Other Regional Roads

Parks and Recreation R Parks and Recreation - restricted

Port Installations Primary Regional Roads Railways State Forests

Waterways

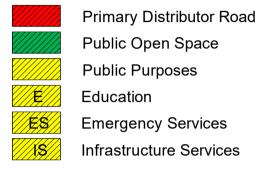
Water Catchments

Public Purposes

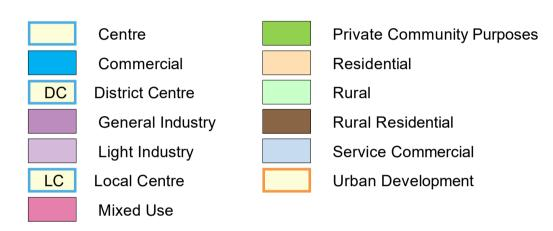
Public Purposes - Car Park Public Purposes - Commonwealth Government Public Purposes - High School Public Purposes - Hospital Public Purposes - Prison Public Purposes - Special Uses Public Purposes - State Energy Commission Public Purposes - Technical School Public Purposes - University WSD Public Purposes - Water Authority of WA

LOCAL SCHEME RESERVES

Civic and Community District Distributor Road Drainage/Waterway **Environmental Conservation** Local Distributor Road Local Road



LOCAL SCHEME ZONES



OTHER CATEGORIES

Scheme Area Boundary Local Government Boundary R20 R Codes A1 Additional Uses R1 Restricted Uses SCA1 Special Control Area - Infrastructure (Perth Airport) SCA2 Special Control Area - Infrastructure (Jandakot Airport) SCA3 Special Control Area - Development Control Area/Plan (former TPS 29)

VERSION No 1

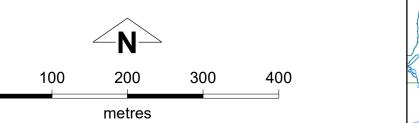
City of Canning

Local Planning Scheme No. 42 (District Scheme)

© 2024 Western Australian Land Information Authority Location information data licensed from Western Australian Land Information Authority (WALIA) trading as Landgate. Copyright in the location information data remains with WALIA. WALIA does not warrant the accuracy or completeness of the

City of Canning

(District Scheme)





by the Western Australian Planning Commission pursuant to section 267B of the Department of Planning,

Planning and Development Act 2005. Whilst all care has been taken to accurately portray the original map, spatial data can be subject to modification over time. If you wish to use a copy of this map in any proceedings, a copy certified by the Commission (or its delegates) under section 267C is evidence of the contents of the electronic map or a part of the map. location information data or its suitability for any particular purpose. If you have questions about the publication or certification of a map, or suspect any omissions or errors in this electronic planning map, please advise the Department of Planning, Lands and Heritage at spatialdata@dplh.wa.gov.au

This electronic planning map has been prepared and made available for public inspection

GOVERNMENT OF WESTERN AUSTRALIA

Local Planning Scheme No. 42

G.Gazette: Tuesday, 26 May 2020 Local Planning Scheme Map No. 11 of 14 MAP: Canning Vale Locality North East

Authorised: T.Servaas

Plot Date: 15 April 2024